

Cautionary Statements



Forward Looking Statements

This announcement contains certain statements with respect to future matters which may constitute "forward-looking statements". Such statements are only predictions and are subject to inherent risks and uncertainties which could cause actual values, results, performance or outcomes to differ materially from those expressed, implied or projected. Investors are cautioned that such statements are not guarantees of future performance and accordingly not to put undue reliance on forward-looking statements due to the inherent uncertainty therein.

Competent Persons' Statements

The information in this report that relates to the Exploration Target within EL4849 is based on and fairly represents information and supporting documentation compiled by Mr Milo Res, a Competent Person who is a Member of the Australasian Institute of Mining and Metallurgy. Mr Res has sufficient experience that is relevant to the style of mineralisation and the type of deposits under consideration and to the activity being undertaken to qualify as a Competent Person as defined in the 2012 Edition of the "Australasian Code for Reporting of Exploration Results, Mineral Resources and Ore Reserves". Mr Res at the release date of the Exploration Target was a full time employee of Iron Road Limited and consents to the inclusion in the report of the matters based on this information in the form and context in which it appears.

The information in this report that relates to Mineral Resources estimated for the Boo-Loo prospect is based on and fairly represents information and supporting documentation compiled by Mr Ian MacFarlane, who is a Fellow of the Australasian Institute of Mining and Metallurgy and at the release date of the Mineral Resource statement was a full time employee of Coffey Mining. Mr MacFarlane has sufficient experience relevant to the style of mineralisation and the type of deposits under consideration and to the activity which he is undertaking to qualify as a Competent Person as defined in the 2004 Edition of the "Australasian Code for Reporting of Exploration Results, Mineral Resources and Ore Reserves". Mr MacFarlane consents to the inclusion in the report of the matters based on his information in the form and context in which it appears.

The information in this report that relates to Mineral Resources estimated for the Murphy South / Rob Roy (MSRR) prospect is based on and fairly represents information and supporting documentation compiled by Ms Heather Pearce, who is a member of the Australasian Institute of Mining and Metallurgy, and at the time of issue was a full time employee of Iron Road Limited. This estimation was peer reviewed by Dr Isobel Clark, who is a Fellow of the Australasian Institute of Mining and Metallurgy and at the release date of the Resource Statement was contracted by Xstract Mining Consultants. Dr Clark has sufficient experience relevant to the style of mineralisation and the type of deposits under consideration and to the activity which she is undertaking to qualify as a Competent Person as defined in the 2004 Edition of the "Australasian Code for Reporting of Exploration Results, Mineral Resources and Ore Reserves". Dr Clark consents to the inclusion in the report of the matters based on the information in the form and context in which it appears.

The information in this report that relates to Mine Reserves estimated for Murphy South / Rob Roy (MSRR) is based on and fairly represents information and supporting documentation compiled by Mr Harry Warries, a Fellow of the Australasian Institute of Mining and Metallurgy, and at the release date of the Reserve Statement was a full time employee of Coffey Mining. Mr Warries has sufficient experience relevant to the style of mineralisation and the type of deposits under consideration and to the activity which he is undertaking to qualify as a Competent Person as defined in the 2012 Edition of the "Australasian Code for Reporting of Exploration Results, Mineral Resources and Ore Reserves". Mr Warries consents to the inclusion in the report of the matters based on his information in the form and context in which it appears.

Exploration Potential

It is common practice for a company to comment on and discuss its exploration in terms of target size and type. The information in this presentation relating to exploration targets should not be misunderstood or misconstrued as an estimate of Mineral Resources or Ore Reserves. Hence the terms Resource(s) or Reserve(s) have not been used in this context. Any potential quantity and grade is conceptual in nature, since there has been insufficient work completed to define them beyond exploration targets and that it is uncertain if further exploration will result in the determination of a Mineral Resource.

Cautionary Statements



Modelling based upon 25 year mine life, consisting of:

- Initial 17 years using Proven and Probable Mining Reserve of 2,071Mt @ 15.5% iron (200x100m, 100x50m diamond drill spacing).
- Further eight years using 28% Measured, 24% Indicated and 48% Inferred Resources of 1,303Mt @ 15.0% iron (200x100m diamond drill spacing).
- Planning underway for a further drilling campaign to extend mine life beyond 30 years.

Base Case Development Model: Encompasses a 25 year mine life, based on existing Ore Reserves and Mineral Resources, producing 21.5Mt of concentrate per annum following a staged ramp up over 2½ years. Modelling does not include revenues from potential third party users of the infrastructure.

Location	Classification	Base Case Development Model	
		Proportion (%)	
MSRR	Proven Ore Reserves	62%	
MSRR	Probable Ore Reserves	6%	
MSRR	Measured Resources	9%	
MSRR	Indicated Resources	8%	
MSRR / BLD	Inferred Resources ¹	15%	

The Reserves, Resources and Exploration Target underpinning the production target have been prepared by a competent person in accordance with the JORC Codes 2012 and 2004 (there being no material changes since the Resources were last reported under the JORC Code 2004):

- 1 There is a low level of geological confidence associated with Inferred Mineral Resources and there is no certainty that further exploration work will result in the determination of Indicated Mineral Resources or that the production target itself will be realised.
- On 26 February 2014, the company announced the results of its definitive feasibility study for the CEIP. All material assumptions underpinning the production target and forecast financial information referred to in the announcement continue to apply and have not materially changed. A copy of that announcement can be obtained from ironroadlimited.com

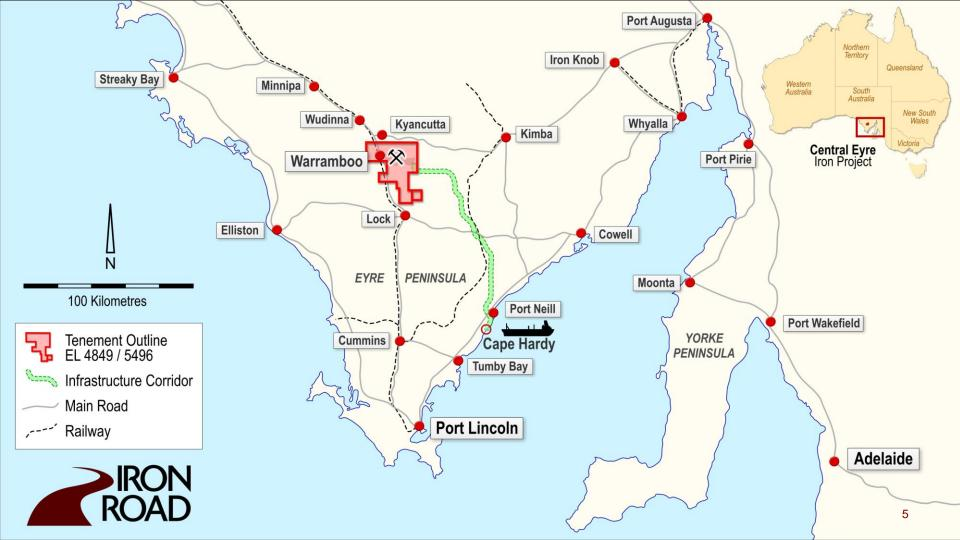
Introduction - Paving the Road

ROAD

Iron Road is advancing the development of Australia's next major integrated iron supply business on the Eyre Peninsula in South Australia.

The CEIP offers:

- Robust financial metrics for both the DFS and optimised case, with debt service and loan life cover ratios supported at current iron ore prices.
- A manufactured product, resulting in a consistent high quality concentrate for life of mine, during a period of forecast declining quality.
- High quality concentrate with advantageous value-in-use characteristics for customers.
- Tangible benefits for local and regional communities.



Supportive State and Federal Governments



- August 2013 Major Development status declared by Deputy Premier Mr John Rau
 - EIS Guidelines issued November 2014
- April 2014 Major Project Facilitation Status declared by Federal Minister for Infrastructure and Regional Development Mr Warren Truss
- Iron Road is the only current South Australian project to receive the Federal recognition
- Allows for project approvals to be considered at highest level of government
- Clear and transparent framework to achieve timely assessment and approvals













A Catalyst For New Opportunities



- Dedicated stakeholder team
- Working with communities
 - Amenity, lifestyle
 - Social
 - Air quality
 - Water and salinity
 - Rehabilitation and mine closure
- Working with all levels of government
- Capacity available for other exporters both minerals and agriculture
- An investment enabler for other previously 'stranded' resources and renewable energy projects
- Grain export MOU signed in February 2014



Local events and community sponsorships



The Next Generation



Experience with large magnetite operations in Australia indicates inefficient and problematic processing, leading to high capital and operating cost outcomes and unsatisfactory production levels. The CEIP offers a simple process supported by a very large simplified mine. To achieve this:

- Iron Road has pursued proven, off-the-shelf technologies, applied in innovative ways to provide straightforward solutions.
- Our studies define a 25 year mine life, high quality, low cost operation producing a coarse magnetite concentrate ideally suited to the sinter market and our customers' needs.
- Sound economics enable the project to support world-class infrastructure assets, including rail and a deep water port.







The project cost structure has transitioned from a base of volatile oil pricing to the potential for long term base load electricity price contracts

Generators have increasing spare capacity as a result of industry contraction (eg. aluminium smelters) and increasing production of green energy.





Infrastructure



Corridor

- One multi-use corridor minimises impacts
- Comprises rail, power line, service road and water pipeline (pipeline for part of route only)

Infrastructure features

- Scalable design philosophy
- Power line to site, possible reinforcement of Eyre Peninsula transmission network
- Potential to link into the Trans-Australian rail network, increasing catchment to an immense area hosting numerous operating mines and resource projects





Capesize and Panamax capable, with additional module offloading facility (MOF).

- Berths for two Capesize vessels, 24/7 in most weather conditions.
- No dredging or breakwater required.
- MOF suitable for unloading heavy lift ships.
- Able to receive containerised consumables.
- Initial 70Mtpa capacity at the ship loader (at 80% utilisation)
 - Able to load a Capesize vessel in approximately 24 hours
- Modular construction
- 1,100 hectares of land secured, readily supports third party users.



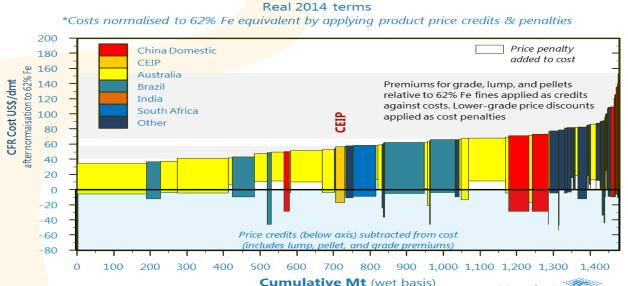
Seaborne Quality Gap Widening



16

- Competitive cost, high grade, complementary blending feedstock
- CEIP positioned in second cost quartile for ALL 2020 suppliers to China
- Circa 1.5Bt China market including expansion growth from the majors

Normalised CFR Costs* of China's Forecast Iron Ore Supply in 2020



www.ironroadlimited.com.au

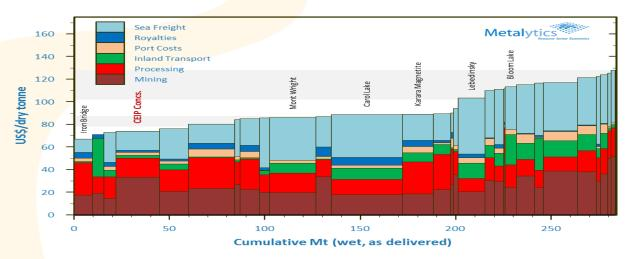
Metalyti

High Grade Project Appeal



- Capital destructive competitors provide both challenges and opportunities
- CEIP positioned in the lowest cost quartile for *high quality concentrate producers* receiving 10-20% price premiums (>62% Fe, low impurities)
- Project partners and offtake equation to drive funding road map

2020 Peer Group Cash Costs - CFR China Basis



Equity Investment Thesis



Premium Product

- High quality Fe concentrate with low impurities to drive sinter plant operating and environmental efficiencies
- •Consistent, premium product expected to displace lower quality domestic and imported feedstocks

Scale

- •Large magnetite resource (and growing) to underwrite 25+ year mine life @ 24Mtpa, incentivising long term stakeholder support from customers, developers, operators and government
- •Regional benefits underpins= strong State and Federal political support for a significant new development

Robust Economics

- •Competitive capital (USD185/t) and operating (USD45/t) costs for a product expected to receive well above benchmark prices
- •Credit ratios supported in current pricing environment with capital improvement opportunities emerging across the construction market

Next Generation

- •Benefits from first mover lessons in Western Australia enabling informed design through IPCC, modularisation, parallel processing trains, waste disposal, water and power usage
- •3 x parallel processing trains @ 8Mtpa each mitigates commissioning and throughput risk

Infrastructure Leverage

- •Low capital intensity for new rail and Capesize port facilities
- Regional mineral and agricultural sector benefits attracting interest from industry investors and infrastructure developers

Project Bankability and Risk Mitigation



Project Definition

- •~USD125M invested over 6+ years, comprehensive feasibility study confirms project design and economics
- Major Development and Major Project Facilitation status granted by State and Federal governments recognises CFIP credentials

Market Risks

- •Premium iron product, deliverable at highly competitive operating cost
- High iron, low impurity feedstocks expected to become increasingly scarce as declining product qualities continue
- Partnering with key customers through strategic equity participation to mitigate volume risks

Construction Risks

- •Softening construction sector encouraging EPC alliance arrangements capital estimates expected to decrease
- •Modularisation facilitates parallel work packages, with foreign interest attracting Export Credit Agency support

Technical Risks

- •Lessons learned from recent developments in Western Australia
- •Mineralogy facilitates simple and effective operating flowsheet using proven design philosophies

Regulatory Risks

- •Strong government support and extensive stakeholder engagement, partnering with communities and regulatory bodies
- •CEIP development to revitalise the Eyre Peninsula and underpin business confidence in South Australia

Project Funding Programme



Development Team Internal, Technical Consultant, Financial Advisor and Legal Team Appointments

Project Due Diligence

Our Technical Journey Presentation

Feasibility Study Data Room

Strategic Investors Steel Mills, Resource Investment Funds, Developers and Infrastructure Investors

Evaluation of Investment Structures

Finalisation of Equity Investment Arrangements

Constructors and Operators

Early Contractor Involvement Evaluation of Key EPC and O&M Proposals

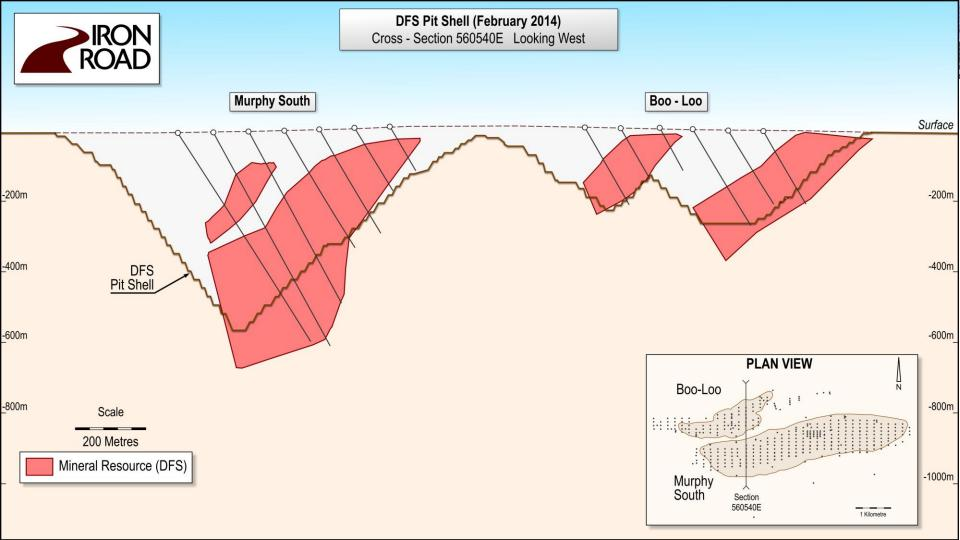
Finalisation of Development and Operation Contracting Framework

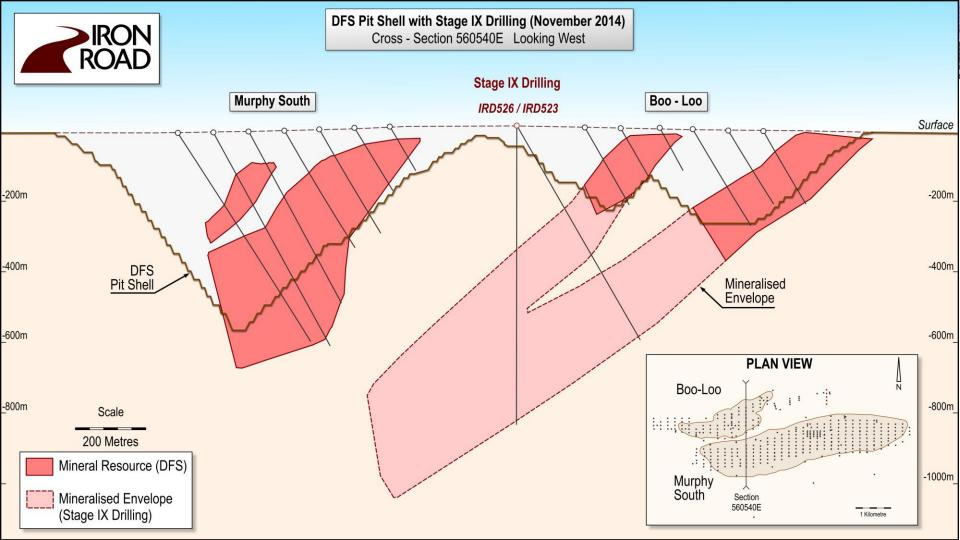
Debt Financiers Discussions with Export Credit Agencies, Commercial Lenders and Debt Investors

Evaluation of Financing Structures

Finalisation of Debt Funding Arrangements

www.ironroadlimited.com.au







CENTRAL EYRE IRON PROJECT PROJECT UPDATE





Appendix 1 – CEIP Resource Statement & Indicative Concentrate Specifications

ALL BY A	

CEIP Global Mineral Resource							
Location	Classification	Tonnes (Mt)	Fe (%)	SiO ₂ (%)	Al ₂ O ₃ (%)	P (%)	
Murphy South/Rob Roy	Measured	2,222	15.69	53.70	12.84	0.08	
	Indicated	474	15.6	53.7	12.8	0.08	
	Inferred	667	16	53	12	0.08	
Boo Loo	Inferred	328	17	52	12	0.09	
Total		3,691	16	53	13	0.08	

The Murphy South/Rob Roy mineral resource estimate was carried out following the guidelines of the JORC Code (2004) by Iron Road Limited and peer reviewed by Xstract Mining Consultants (Rob Roy). The Boo Loo mineral resource estimate was carried out following the guidelines of the JORC Code (2004) by Coffey Mining Ltd. It has not been updated since to comply with the JORC Code 2012 on the basis that the information has not materially changed since it was last reported.

CEIP Indicative Concentrate Specification – 120 micron (p80)											
Iron (Fe)SiO2Al2O3CaOMgOTiO2MnNa2OK2OSP						LOI					
>66.5%	<3.5%	<2.0%	0.10%	0.5%	0.3%	0.6%	0.085%	0.125%	<0.005%	<0.005%	-2.6

Appendix 2 – CEIP Reserve Statement

	-10				-1
	-11	D)		M	4
1		IR(#
atti	-	4	M	-51	
W.	24		74		
1					all.
ALC: U			14	-44	4

CEIP Global Mineral Reserve						
LocationTonnes (Mt)Fe (%)						
Marine Courte / Dale Day	Proved	1,871	15.6			
Murphy South/Rob Roy	Probable	200	15.1			
Total		2,071	15.5			

The information in this report that relates to Reserves estimated for Murphy South / Rob Roy (MSRR) is based on and fairly represents information and supporting documentation compiled by Mr Harry Warries, a Fellow of the Australasian Institute of Mining and Metallurgy, and an employee of Coffey Mining. Mr Warries has sufficient experience relevant to the style of mineralisation and the type of deposits under consideration and to the activity which he is undertaking to qualify as a Competent Person as defined in the 2012 Edition of the "Australasian Code for Reporting of Exploration Results, Mineral Resources and Ore Reserves". Mr Warries consents to the inclusion in the report of the matters based on his information in the form and context in which it appears. See the Company's announcement made 26 February 2014. The Company is not aware of any new information or data which materially affects the information, and all material assumptions and technical parameters underpinning the estimates continue to apply and have not materially changed.

Appendix 3 – CEIP Exploration Target



The Exploration Target for EL4849 was released by Iron Road Limited (IRD) during late 2013 (ASX Release dated 11 September 2013). This target potential was determined to be 8 to 17Bt in the range 14% to 20% iron* and included Priority 1, 2 and 3 ranked targets.

This estimate has subsequently resulted in an Exploration Target of 10 to 21Bt in the range 14% to 20% iron*. See the Company's announcement made 26 February 2014. The Company is not aware of any new information or data which materially affects the information.

• The term "exploration resource potential" should not be misunderstood or misconstrued as an estimate of Mineral Resources and Reserves as defined by the JORC Code (2012), and therefore the terms have not been used in this context. The potential quantity and grade is conceptual in nature and there has been insufficient exploration to estimate a Mineral Resource. It is uncertain if further exploration or feasibility study will result in the determination of a Mineral Resource or Mining Reserve.

Ranked targets are based on the results of 56 reverse circulation and diamond core holes drilled at various regional targets. The results of the drilling are detailed in an IRD ASX release dated 31 May 2011. The completion of eight stages of drilling, predominately at the Warramboo Project Area has increased the understanding of the magnetite distribution within gneiss units and produced a Global Mineral Resource of 3.7Bt at 16% Iron.

Target	No. Holes	Drilled metres
Collins	8	1,436
Boo Loo East	15	2,246
Ben's Hill	9	2,336
Joshua	3	799
Fairview East	6	1,220
Hambidge	12	5,574
Hambidge North	3	883
TOTAL	56	14,494

EL4849 regional exploratory drilling

Appendix 3 – CEIP Exploration Target (continued)



The potential of the Hambidge Project Area has been further enhanced by the recent completion of inversion modelling of the detailed geophysical survey over Hambidge and immediate surrounds (Hawke, 2014).

A reassessment of the Exploration Target for the Hambidge Prospect has indicated that the mineralisation is wide and deep, increasing the potential depth of the mineralisation to at least 600m. This is consistent with projections from drilling, geophysical inversion modelling and actual depth of mineralisation at the Murphy South prospect.

It is envisaged that, subject to project funding, exploratory and resource definition, drilling will be undertaken at the highest priority targets, notably Boo Loo East, Boo Loo Gap, South Deeps and Hambidge, within the next 24 months. Lower priority targets will be assessed in the future.

The assumptions used to estimate the conceptual tonnages are:

- The Murphy South Rob Roy Measured and Indicated Resource yielded 400Mt/km; assuming 50% conversion for geophysical anomalies then an expectation of 200Mt/km was used for ranked targets.
- The mineralisation is projected to between -200m and -600m below the surface.
- An average depth to the fresh rock is 50m.
- The dip of the mineralisation is in a range of -40° to -70°.
- Thicknesses with a true width of 40 200m.
- An average density of the fresh rock of 3.1g/cm².
- Head Grades range from 14%-20% Fe.

Based on the above assumptions, the interpreted exploration tonnage for the Ranked 1 & 2 targets is 9Bt to 17Bt. These targets account for 57.5km in strike length.

The lower magnetic intensity targets were ranked 3 with a strike length of 15km and suggest a possible tonnage potential of 1Bt to 4Bt.

Appendix 3 – CEIP Exploration Target (continued)





Target Rank	Target ID	Strike (km)	Depth (m)
1	Boo Loo East	3.0	400
1	Gap	1.5	400
1	Hambidge	13.0	600
1	Boo Loo West	1.5	400
1	South Deeps	4.0	600
1	Collins	2.0	300
1	Bobtail	1.5	300
1	Ben's Hill	5.0	300
1	Joshua	2.5	300
1	Fairview	3.0	250
1	Fairview East	3.5	250
Total		40.5	
2	R2T1	3	300
2	R2T2	2	300
2	R2T3	2	300
2	R2T4	2	300
2	R2T5	3	250
2	R2T6	1	250
2	R2T7	4	250
Total		17	
3	R3T1	4	300
3	R3T2	2	300
3	R3T3	3	300
3	R3T4	3	250
3	R3T5	2	250
3	R3T6	2	250
Total		15	

Exploration Target on EL4849 classified by rank

EL4849 Aeromagnetic Targets and strike length